Energy Research Journal 3 (1): 20-26, 2012 ISSN 1949-0151 © 2012 Science Publications doi:10.3844/erjsp.2012.20.26 Published Online 3 (1) 2012 (http://www.thescipub.com/erj.toc)

Natural Radioactivity at an Uraniferous Site

¹Claudio de Carvalho Conti, ²Esau Francisco Sena Santos and ¹Isabel Cristina Poquet Salinas

¹Institute for Radioprotection and Dosimetry-IRD/CNEN, Radioprotection Division, Salvador Allende Avenue, s/no, P.O. Box 37750, CEP 22783-127, Barra da Tijuca, Rio de Janeiro, Brazil
²National Observatory-ON/CNPq, General Jose Cristino Avenue, 77, CEP 20921-400, Rio de Janeiro, RJ, Brazil

Received 2012-09-05, Revised 2013-01-03; Accepted 2013-02-14

ABSTRACT

The aim of this study is to evaluate the soil composition, the radioactive isotopes concentration and the outdoor air Kerma in the region of the Uraniferous Province of Lagoa Real, Bahia State, located at northeast of Brazil. It has used data from an airborne gamma-ray survey previously carried out in the region, namely Projeto Sao Timoteo and computer simulations of the soil and radiation transport by the Monte Carlo method. The simulation, considering environmental characteristics, mainly soil chemical composition and density, provide means to evaluate the air Kerma rate due to radionuclides present in the different types of soils. The evaluation was carried out considering the main contributors to the terrestrial natural radioactivity: ⁴⁰K and the isotopes of the radioactive series of ²³⁸U and ²³²Th. In radiometric studies used to quantify exposure to natural radioactivity, a normal trend showed that regions with high values of the surface distribution of radionuclides had the highest values of air Kerma. The highest value was found for soil type LVe1 (146.40 nGy.h⁻¹ average, ranging from 23.97 nGy.h⁻¹ to 450.62 nGy.h⁻¹), this type of soil and most of the anomalies located in this region, being rich in silica minerals, is of granitic rocks type.

Keywords: Natural Radioactivity, Monte Carlo, Air Kerma, Airborne Gamma-Ray Survey

1. INTRODUCTION

The Province of Lagoa Real is located in southcentral portion of the state of Bahia in the northeastern region of Brazil, as shown in **Fig. 1**. There are, in this area, thirty three uraniferous anomalies which were identified during an airborne gamma-ray survey, as part of a project called Projeto São Timóteo held in 1979.

The distribution map of the surface absorbed dose rate in air, obtained from the airborne gamma-ray survey by the Projeto São Timóteo is shown in **Fig. 2**. The average absorbed dose in air was 61.08 nGy.h^{-1} , whereas the highest values are related to the central region of the map. According to Lobato *et al.* (1982) and Maruejol *et al.* (1987) this region is composed essentially of granitic soil and, in its entirety, is composed of minerals rich in silica (albite, biotite, quartz). Dickson and Scott (1997) and IAEA (2003) say that, in such a case, the soil has a high content of K, U and Th. On the other hand, the soils surrounding the province are derived from geologies impoverished in silica, which is composed of basic rocks and ultra-basic and, hence, present depleted levels of K, U and Th. The radioactivity in a given soil is directly related to radioactive material present in its composition due to processes occurred during its formation. The airborne gamma-ray survey reflects the geochemical variation of K, U and Th from the top 50 cm of the surface of the Earth (IAEA, 2003). Therefore, this study was based on the fact that these features were preserved according to a geological/pedological study of the Brazilian Agricultural Research Corporation-EMBRAPA (1979). The soil map of the province shown in **Fig. 3** shows the uraniferous anomalies.

Computational simulation must be representative of the actual scenario, hence, it was considered in the simulation the soil composition of the Uraniferous Province of Lagoa Real to calculate the air Kerma. The soil's density used for the simulation was 1.8 g.cm⁻³, based on EMBRAPA (1979). The classification of four types of soil in the province also followed the pattern of EMBRAPA (1979), which were characterized as: LVe1 (latosol eutrophic red/yellow), LVe5 (latosol eutrophic red/yellow type A), LVd13 (latosol dystrophic red/yellow type A) and PE34 (podzolic red/yellow, equivalent eutrophic).

Corresponding Author: Claudio de Carvalho Conti, Institute for Radioprotection and Dosimetry-IRD/CNEN, Radioprotection Division Salvador Allende Avenue, s/no, P.O. Box 37750, CEP 22783-127, Barra da Tijuca, Rio de Janeiro, Brazil



Claudio de Carvalho Conti et al. / Energy Research Journal 3 (1) (2012) 20-26

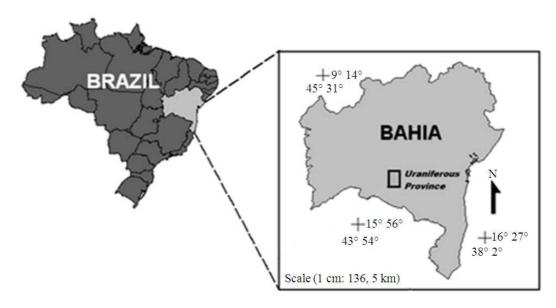


Fig. 1. Area of the Uraniferous Province of Lagoa Real

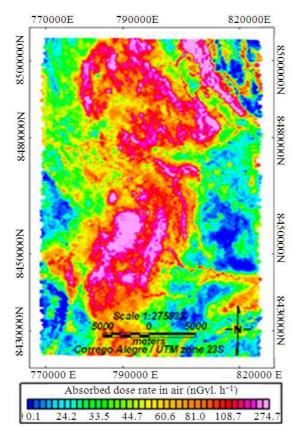


Fig. 2. Distribution of the absorbed dose rate in air in the studied area

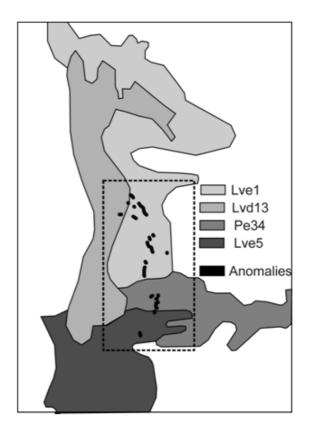


Fig. 3. Soil map of the Uraniferous Province of Lego Real (EMBRAPA, 1979)



 Table 1. Chemical composition of soil used for the simulation

Element	(%)
Н	0,0589
С	-
0	48,5853
Na	2,2852
Mg	0,3135
Al	7,3351
Si	33,6924
Р	0,0785
K	4,5326
Ca	0,9507
Ti	0,2218
Mn	0,0465
Fe	1,8996

Soil type LVe1 covers most of the province and it is the pattern of a granitic geological origin, where most of the uranium anomalies are found in the region. Furthermore, soil type PE34, for example, which has the smallest levels of anomalies, is related to basic rock and ultrabasic. **Table 1** shows the chemical composition of soils used for the simulation and **Table 2** shows the concentration of K, U and Th in the four soil types encountered in the province.

This study uses the MCNP5 Monte Carlo computer code for the simulations order to derive conversion factors from soil concentration of natural radioactivity to air Kerma rate. The radionuclides concentrations in the soil were taken from the airborne gamma-ray survey data previously held in the same area, namely Projeto São Timóteo.

Finally, the results of this study serve as a parameter in the assessment of the radiological risk, since this area contains a surrounding population of about 173.145 inhabitants. The production of energy must be conducted in a safe manner for the environment, including humans and biota and be aware that the mining industries may generate large amount of Naturally Occurring Radioactive Material (NORM).

2. MATERIALS AND METHODS

Monte Carlo methods have been widely used for exposure calculation (Clouvas *et al.*, 2000; Conti *et al.*, 1999; Jacob and Paretzke, 1987; Meckbach *et al.*, 1996; Salinas *et al.*, 2006a; 2006b; 2007; LANL, 2003) and have also been used in this study to perform the radiation transport calculation.

The geometry considered was a 400 m radius open field, without any surrounding construction; a 50 cm layer of soil of 1.8 g.cm^{-3} density and chemical composition according to the its type and; a 200 m layer

of air of 1.205E-3 g.cm⁻³ density above ground to account for scattering. The detection region consists of an air filled sphere with a radius of 50 cm, centered at 1m above the soil-air interface.

As this study aims the determination of the air Kerma in an open space, the source consists of gamma rays emitted isotropically due to radioactive material distributed homogeneously in the ground. The photons were discarded only beyond the region of interest.

The results from the computational calculation by Monte Carlo method are the score of the energy fluence density over the detection region. The energy fluence density is then multiplied by the energy transfer coefficient (Nowotny, 1998) and integrated over the energy range in order to calculate the air Kerma by Equation 1 (ICRUM, 1980):

$$\mathbf{K} = \boldsymbol{\varnothing} \left[\mathbf{E} \left(\boldsymbol{\mu}_{tr} \, / \, \boldsymbol{\rho} \right)_{air} \right] \tag{1}$$

where, "K" is the air Kerma; " \emptyset " is the energy fluencedensity over the sphere surface; "E" is the photon energy and " $(\mu_{tr}/\rho)_{air}$ " is the mass energy transfer coefficient for air (Nowotny, 1998).

Conversion factors from soil concentration to air Kerma were determined for 50, 500, 1000, 2000 and 3000 KeV as shown in **Table 3**. The obtained curve was used to calculate de conversion factors in the energy range of the natural gamma emitters for the geometry described previously. The curve was plotted and fitted by Equation 2.

$$y = 41.6x - 1659 \tag{2}$$

where, y is the outdoorair Kerma in Gy/Bq.s.m⁻³ and "x" is the photon energy in KeV.

The results were compared to the values calculated by Eckerman and Ryman (1993), which were calculated for a similar geometry, but different chemical composition and density of the soil, also shown in **Table 3**.

Table 2 Concentration of ⁴⁰K, ²³⁸U and ²³²Th series in the four soil types studied in the Uraniferous Province of Lagoa.

It is possible to observe a similar pattern, with the air Kerma values increasing with energy in a similar manner. Although the results are very close, this study's values are lower with a difference of up to 16%, which is due to the differences in the soil density and chemical composition.



Claudio de Carvalho Conti et al. / Energy Research Journal 3 (1) (2012) 20-26

Table 2. Concentration of ⁴⁰K, ²³⁸U and ²³²Th series in the four soil types studied in the Uraniferous Province of Lagoa Real Projeto São Timóteo, 1979

	Average (MinMax.) in Bq.Kg ⁻¹		
Soil	 Potassium	Uranium	Thorium
PE34	528,97 (37,56-2065,80)	32,11(3,21-120,91)	59,72(6,90-280,83)
LVe1	845,97 (78,25-1871,74)	68,79(13,71-285,53)	139,06(25,01-421,27)
LVd13	610,35 (50,08-1777,84)	51,87(9,51-204,52)	107,39(18,55-366,13)
LVe5	732,42 (59,47-2169,09)	51,99(8,27-198,22)	101,09(15,23-345,14)

Table 3. Values of the outdoor air Kermacalculated for different energies (50, 500, 1000, 2000 and 3000 KeV)

	$(Gy/Bq.s.m^{-3})$		
	Results obtained	Literature	
Energy (KeV)	by this work	(Eckerman and Ryman, 1993)	
50	2,97E+02	3,16E+02	
500	1,85E+04	2,15E+04	
1000	4,04E+04	4,55E+04	
2000	8,24E+04	9,35E+04	
3000	1,22E+05	-	

Table 4. Air Kerma rates for each type of soil due to 40K

	[nGy.h ⁻¹], Average (MinMax.)			
Potassium	PE34	LVel	LVd13	LVe5
⁴⁰ K	21,35(1,52-83,39)	34,00(3,16-75,55)	24,64(2,02-71,76)	29,56(2,40-87,56)

Table 5. Air Kerma rates for each type of soil due to 238U series $[nGy, h^{-1}]$. Average (Min -Max.)

	[nGy.h ⁻], Average (MinMax.)			
²³⁸ U series	 PE34	LVe1	LVd13	LVe5
²³⁸ U	$1,17.10^{-4}(1,17.10^{-5}-4,41.10^{-4})$	$2,51.10^{-4}(5,00.10^{-5}-1,04.10^{-3})$	$1,89.10^{-4}(3,47.10^{-5}-7,46.10^{-4})$	$1,90.10^{-4}(3,02.10^{-5}-7,23.10^{-4})$
²³⁴ Th	$3,44.10^{-2}(3,44.10^{-3}-1,30.10^{-1})$	$7,37.10^{-2}(1,47.10^{-2}-3,06.10^{-1})$	$5,56.10^{-2}(1,02.10^{-2}-2,19.10^{-1})$	$5,57.10^{-2}(8,87.10^{-3}-2,12.10^{-1})$
^{234m} Pa	8,97.10 ⁻² (8,97.10 ⁻³ -3,38.10 ⁻¹)	$1,92.10^{-1}(3,83.10^{-2}-7,98.10^{-1})$	$1,45.10^{-1}(2,66.10^{-2}-5,72.10^{-1})$	$1,45.10^{-1}(2,31.10^{-2}-5,54.10^{-1})$
²³⁴ Pa	$2,13.10^{-2}(2,13.10^{-3}-8,01.10^{-2})$	$4,56.10^{-2}(9,09.10^{-3}-1,89.10^{-1})$	$3,44.10^{-2}(6,30.10^{-3}-1,36.10^{-1})$	$3,45.10^{-2}(5,48.10^{-3}-1,31.10^{-1})$
²³⁴ U	$3,79.10^{-4}(3,79.10^{-5}-1,43.10^{-3})$	$8,12.10^{-4}(1,62.10^{-4}-3,37.10^{-3})$	$6,12.10^{-4}(1,12.10^{-4}-2,41.10^{-3})$	$6,14.10^{-4}(9,77.10^{-5}-2,34.10^{-3})$
²³⁰ Th	$1,65.10^{-3}(1,65.10^{-4}-6,22.10^{-3})$	$3,54.10^{-3}(7,06.10^{-4}-1,47.10^{-2})$	$2,67.10^{-3}(4,90.10^{-4}-1,05.10^{-2})$	$2,68.10^{-3}(4,26.10^{-4}-1,02.10^{-2})$
²²⁶ Ra	$4,39.10^{-2}(4,39.10^{-3}-1,65.10^{-1})$	$9,40.10^{-2}(1,87.10^{-2}-3,90.10^{-1})$	$7,09.10^{-2}(1,30.10^{-2}-2,80.10^{-1})$	$7,11.10^{-2}(1,13.10^{-2}-2,71.10^{-1})$
²²² Rn	$3,05.10^{-3}(3,05.10^{-4}-1,15.10^{-2})$	$6,54.10^{-3}(1,30.10^{-3}-2,72.10^{-2})$	$4,93.10^{-3}(9,05.10^{-4}-1,95.10^{-2})$	$4,95.10^{-3}(7,87.10^{-4}-1,89.10^{-2})$
²¹⁴ Pb	$1,74.10^{\circ}(1,74.10^{-1}-6,53.10^{\circ})$	$3,72.10^{0}(7,41.10^{-1}-1,54.10^{1})$	$2,80.10^{\circ}(5,14.10^{-1}-1,11.10^{1})$	$2,81.10^{0}(4,47.10^{-1}-1,07.10^{1})$
²¹⁴ Bi	$1,24.10^{1}(1,24.10^{-4},68.10^{1})$	$2,66.10^{1}(5,30.10^{0}-1,10.10^{2})$	2,01.10 ¹ (3,68.10 ⁰ -7,91.10)	$2,01.10^{1}(3,20.10^{0}-7,67.10^{1})$
²¹⁰ Tl	$8,91.10^{-3}(8,91.10^{-4}-3,35.10^{-2})$	$1,91.10^{-2}(3,80.10^{-3}-7,92.10^{-2})$	$1,44.10^{-2}(2,64.10^{-3}-5,67.10^{-2})$	$1,44.10^{-2}(2,30.10^{-3}-5,5.10^{-2})$
²¹⁰ Pb	$2,30.10^{-3}(2,30.10^{-4}-8,66.10^{-3})$	$4,93.10^{-3}(9,82.10^{-4}-2,04.10^{-2})$	$3,71.10^{-3}(6,81.10^{-4}-1,46.10^{-2})$	$3,72.10^{-3}(5,92.10^{-4}-1,42.10^{-2})$
Total	14,36(1,44-54,08)	30,77(6,13-127,72)	23,20(4,25-91,48)	23,26(3,7-88,67)

The conversion factors from concentration to air Kerma $(nGy.h^{-1}/Bq.Kg^{-1})$ were calculated for ^{40}K and radionuclides from the ^{238}U and ^{232}Th series and multiplied by the value of the concentration $(Bq.Kg^{-1})$ for each soil type of the Province of Lagoa Real derived from the Projeto São Timóteo data, shown in Table 2, in order to calculate the air Kerma rate outdoor $(nGy.h^{-1})$ as shown in Equation 3:

$$\left[nGy.h^{-1} / Bq.Kg^{-1} \right] \cdot \left[Bq.Kg^{-1} \right] = nGy.h^{-1}$$
(3)

3. RESULTS

The results for the air Kerma rates for each type of soil due to 40 K is shown in **Table 4 and 5** shows the contribution of each radionuclide from the 238 U series; Table 6 shows the contribution of each radionuclide from the 232 Th series and **Table 7** shows the total outdoor air Kerma rate in the Uraniferous Province of Lagoa Real.

Figure 4 shows a comparison of the average values of air Kerma over the entire surveyed area, including all types of soils and each individual soil of the hot spots studied in this study.



Claudio de Carvalho Conti et al. / Energy Research Journal 3 (1) (2012) 20-26

Table 6. Air Kerma rates	s for each	type of soil	due to ²³² Th series
--------------------------	------------	--------------	---------------------------------

	[nGy.h ⁻¹], Average (MinMax.)			
²³² Th Series	 PE34	LVel	LVd13	LVe5
²³² Th	$1,45.10^{-3}(1,68.10^{-4}-6,82.10^{-3})$	$3,38.10^{-3}(6,07.10^{-4}-1,02.10^{-2})$	$2,61.10^{-3}(4,5.10^{-4}-8,89.10^{-3})$	2,45.10 ⁻³ (3,70.10 ⁻⁴ -8,38.10 ⁻³)
²²⁸ Ra	0	0	0	0
²²⁸ Ac	$1,31.10^{1}(1,52.10^{0-6},18.10^{1})$	$3,06.10^{1}(5,5.10^{0}-9,26.10^{1})$	$2,36.10^{1}(4,08.10^{0}-8,05.10^{1})$	$2,22.10^{1}(3,35.10^{0}-7,59.10^{1})$
²²⁸ Th	$2,05.10^{-2}(2,36.10^{-3}-9,62.10^{-2})$	$4,76.10^{-2}(8,57.10^{-3}-1,44.10^{-1})$	$3,68.10^{-2}(6,36.10^{-3}-1,25.10^{-1})$	$3,46.10^{-2}(5,22.10^{-3}-1,18.10^{-1})$
²²⁴ Ra	$1,28.10^{-1}(1,48.10^{-2}-6,02.10^{-1})$	$2,98.10^{-1}(5,36.10^{-2}-9,03.10^{-1})$	$2,30.10^{-1}(3,98.10^{-2}-7,85.10^{-1})$	$2,17.10^{-1}(3,26.10^{-2}-7,40.10^{-1})$
²²⁰ Rn	8,92.10 ⁻³ (1,03.10 ⁻³ -4,19.10 ⁻²)	$2,08.10^{-2}(3,73.10^{-3}-6,29.10^{-2})$	$1,60.10^{-2}(2,77.10^{-3}-5,47.10^{-2})$	$1,51.10^{-2}(2,27.10^{-3}-5,15.10^{-2})$
²¹² Pb	$1,53.10^{\circ}(1,77.10^{-1}-7,18.10^{\circ})$	$3,56.10^{\circ}(6,40.10^{-1}-1,08.10^{1})$	$2,75.10^{\circ}(4,75.10^{-1}-9,37.10^{\circ})$	$2,59.10^{\circ}(3,89.10^{-1}-8,83.10^{\circ})$
¹² Bi	$1,57.10^{\circ}(1,82.10^{-1}-7,39.10^{\circ})$	$3,66.10^{\circ}(6,58.10^{-1}-1,11.10^{1})$	$2,83.10^{\circ}(4,88.10^{-1}-9,63.10^{\circ})$	$2,66.10^{\circ}(4,01.10^{-1}-9,08.10^{\circ})$
⁰⁸ Tl	$1,87.10^{1}(2,16.10^{0}-8,78.10^{1})$	$4,35.10^{1}(7,82.10^{0}-1,32.10^{2})$	$3,36.10^{1}(5,80.10^{0}-1,14.10^{2})$	$3,16.10^{1}(4,76.10^{0}-1,08.10^{2})$
Fotal	35,07(4,05-164,88)	81,64(14,68-247,34)	63,05(10,89-214,97)	59,36(8,94-202,64)

Table 7. Total air Kerma rates for each type of soil to 40 K+ 238 U series + 232 Th series

		$[nGy.h^{-1}]$	
Soil		$(^{40}\text{K}+^{238}\text{U series}+^{232}\text{Th series})$	Total
PE34	Average	(21,35+14,36+35,07)	70,78
	Min.	(1,52+1,44+4,05)	7,00
	Max.	(83,39+54,08+164,88)	302,36
LVe1	Average	(34,00+30,77+81,64)	146,40
	Min.	(3,16+6,13+14,68)	23,97
	Max.	(75,55+127,72+247,34)	450,62
LVd13	Average	(24,64+23,20+63,05)	110,89
	Min.	(2,02+4,25+10,89)	17,17
	Max.	(71,76+91,48+214,97)	378,22
LVe5	Average	(29,56+23,26+59,36)	112,18
	Min.	(2,40+3,70+8,94)	15,04
	Max.	(87,56+88,67+202,64)	378,87

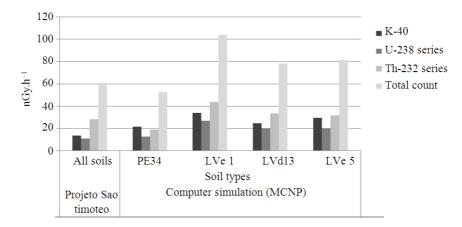


Fig. 4. Comparison of external gamma exposure between the Projeto São Timóteo (total area) and computer simulation results for each soil type in the area of the Uraniferous Province of Lagoa Real

4. DISCUSSION

The soil type LVe1 showed the highest average value (34 nGy.h^{-1}) due to ${}^{40}\text{K}$ as shown in **Table 4**. Maruejol *et al.* (1987) reports a high concentration of potassium in the soil of the Province of Lagoa Real and

described a removal of potassium rocks of the province during a geochemical process known as sodium metasomatism, where potassium has been largely replaced from the rock and thus triggered their increased concentration in the surface. The dispersion between the minimum and maximum of air Kerma rate due to 40 K and



the soil types are also shown on **Table 4** which are typical for radiometric measurements in areas with radioactive anomalies, because of the differences between the values mapped on the anomalies and the surrounding areas.

According to Saito and Jacob (1995), more than 90% of the air Kerma rate of the ²³⁸U series originates from the contribution of two radionuclides only, ²¹⁴Bi and ²¹⁴Pb which is confirmed by this study. As shown in **Table 5**, the largest contribution from the ²³⁸U series is due to the ²¹⁴Bi (~85%) and secondarily due to the ²¹⁴Pb (~12%), considering the average values for all soil types. This explains why, for example, the photon energy of 1.76 MeV of ²¹⁴Bi can be used as reference for detecting the spectrum channel tracking uranium.

The values of the air Kerma rate shown in **Table 4** and **5** are highly dependent on the variation of the concentration values shown in **Table 2**, following the trend of their behavior in each type of soil, which implies higher values for soil type LVe1 and lower to the soil type PE34.

Regarding the ²³²Th series, as shown in **Table 6**, it is estimated that the radionuclides ²²⁸Ac and ²⁰⁸Tl contribute with about 90% and radionuclides ²¹²Pb and ²¹²Bi with about 9% to the total air Kerma. These data is also in agreement with the results presented by Saito and Jacob (1995) for this series. It explains the reason why the 2.6 MeV gamma energy of the ²⁰⁸Tl can be used as reference for the screening of thorium. In the simulations proposed, the photons due to ²²⁸Ra decay were completely attenuated in the path source-detector and that is the reason why its contribution was nearly zero. Considering the average values, the results for air Kerma rates for the ²³²Th series, as shown in **Table 6**, are higher for soil type LVe1 followed by types LVd13 and LVe5, showing very close values and type PE34 as the soil with lowest values.

LVd13 and LVe5, showing very close values and type PE34 as the soil with lowest values.

Kerma rates for the 232 Thseries, as shown in **Table** 6, are higher for soil type LVe1 followed by types LVd13 and LVe5, showing very close values and type PE34 as the soil with lowest values.

proposed, the photons due to ²²⁸Ra decay were completely attenuated in the path source-detector and that is the reason why its contribution was nearly zero. Considering the average values, the results for air Kerma rates for the ²³²Thseries, as shown in **Table 6**, are higher for soil type LVe1 followed by types LVd13 and LVe5, showing very close values and type PE34 as the soil with lowest values. As shown in **Table 7**, the estimated contribution of 40 K, 232 Th and 238 U series for the outdoor air Kerma rate ranged, on average, from 70.78 nGy.h⁻¹, for soil type PE34, to 146.40 nGy.h⁻¹, for soil type LVe1, which is the world estimated average for air Kerma rate for outdoor environments. Considering the contribution of 40 K, 232 Th and 238 U series, the maximum value of air Kerma rate was found to be 450.62 nGy.h⁻¹, for soil type LVe1 and the lowest value to be 7 nGy.h⁻¹, for soil type PE34.The contribution of the background radiation is 59 nGy.h⁻¹, varying from country to country in the range of 18 nGy.h⁻¹ to 93 nGy.h⁻¹ (UNSCEAR, 2000).

In percentage terms, the ⁴⁰K contributes about 30% (soil type PE34), ²³²Th series contributes, at most, about 58% (soil types LVe1 and LVd13) and ²³⁸U series on average about 20% (soil types PE34, LVe1, LVd13 and LVe5) to the total air Kerma rate in each type of studied soils.

The gamma rays due to the 235 U series contribute very little to the gamma ray field at the ground surface in natural environment. Uranium in nature is distributed around 0.7% of 235 U and about 99.3% of 238 U and hence the series of the latter is much more relevant for assessing the radiological risk.

4. CONCLUSION

This study aims de evaluation of soil type and air Kerma above ground in the Province of Lagoa Real located Brazil based on the data originated from aerial survey of the Projeto São Timóteo project.

As expected, he levels of natural radionuclides are directly linked to the content of silica in rocks and soils, confirming the pattern determined by IAEA (2003) and Dickson and Scott (1997). Therefore, regions rich in silica exhibit radiometric measurements with higher values. Furthermore, regions derived from basic and ultra-basic rocks have lower levels of radionuclides and, consequently, lower levels of radiometric measurements.

Soil type LVe1, which is rich in silica, presents higher values of air Kerma for 40 K (34 nGy.h⁻¹ average) and the radioactive series of 238 U (30,77 nGy.h⁻¹ average) and 232 Th (81,64 nGy.h⁻¹ average), while soil type PE34, which is derived from basic and ultra-basic rocks present the lower values of air Kerma for 40 K (21,35 nGy.h⁻¹ average) and the radioactive series of 238 U (14,36 nGy.h⁻¹ average) and 232 Th (35,07 nGy.h⁻¹ average).

The simulation results also reflected the behavior of external gamma exposure data of airborne gamma-ray survey previously conducted in the region of the province as shown in **Fig. 4**. It also shows the greater



contribution of 232 Th series, present in higher concentrations than the 238 U series and the sodium metasomatism event that occurred in the province increased the surface contribution of 40 K.

5. ACKNOWLEDGEMENT

Special thanks to DIMAP/CNEN for allowing the use of the data from the Projeto São Timóteo for this study.

6. REFERENCES

- Clouvas, A., S. Xanthos, M. Antonopoulos-Domis and J. Silva, 2000. Monte carlo calculation of dose rate conversion factors for external exposure to photon emitters in soil. Health Phys., 78: 295-302. DOI: 10.1097/00004032-200003000-00007
- Conti, C.C., L. Bertelli and R.T. Lopes, 1999. Agedependent dose in organs per unit air Kerma free-inair: Conversion coefficients for environmental exposure. Radiat. Prot. Dosim., 86: 39-44. DOI: 10.1093/oxfordjournals.rpd.a032923
- Dickson, B.L. and K.M. Scott, 1997. Interpretation of aerial gamma-ray surveys-adding the geochemical factors. AGSO J. Aust. Geol. Geophys., 17: 187-200.
- Eckerman, K.F. and J.C. Ryman, 1993. External Exposure to Radionuclides in Air, Water and Soil. 1st Edn., U.S. EPA., Washington, D.C., pp: 235.
- EMBRAPA, 1979. Levantamento exploratorioreconhecimento de solos da margem direita do Rio Sao Francisco, estado da Bahia. Recife.
- IAEA, 2003. Guidelines for Radioelement Mapping Using Gamma RAY Spectrometry Data. 1st Edn., Renouf Publishing Company Limited, Vienna, ISBN-10: 9201083033, pp: 173.
- ICRUM, 1980. Radiation Quantities and Units. 1st Edn., ICRUM, Washington, pp: 25.
- Jacob, P. and H.G. Paretzke, 1987. Dose-rate conversion factors for external gamma exposure. Nucl. Instrum. Methods Phys. Res. A., 255: 156-159. DOI: 10.1016/0168-9002(87)91092-8

- LANL, 2003. MCNP. A general Monte Carlo n-Particle Transport Code. Overview Theory.
- Lobato, L.M., J.M.A. Forman, K. Fuzikawa, W.S. Fyfe and R. Kerrich, 1982. Uranium enrichment in Archean basement: Lagoa Real, Brazil. Soc. Br. Geol., 12: 484-486.
- Maruejol, P., M. Cuney, K. Fuzikawa, A.M. Netto and B. Poty, 1987. The Lagoa Real subalkaline granitic complex (South Bahia, Brazil): A source for uraniun mineralizations associated with Na-Ca metassomatism. Revista Brasileira Geociencias, 17: 578-594.
- Meckbach, R., I.K. Bailiff, Y. Goksu, P. Jacob and D. Stoneham, 1996. Calculation and measurement of depth dose distributions in bricks. Radiat. Prot. Dosim., 66: 183-186. DOI: 10.1093/oxfordjournals.rpd.a031712
- Nowotny, R., 1998. XMUDAT: Photon attenuation data on PC. IAEA, Vienna.
- Saito, K. and P. Jacob, 1995. Gamma ray fields in the air due to sources in the ground. Radiat. Prot. Dosim., 58: 29-45.
- Salinas, I.C.P., C.C.C. Conti and R.T. Lopes, 2006a. Effective density and mass attenuation coefficient for building material in Brazil. Appl. Radiat. Isotopes, 64: 13-18. DOI: 10.1016/j.apradiso.2005.07.003
- Salinas, I.C.P., C.C.C. Conti and R.T. Lopes, 2006b. Gamma shielding factor for typical houses in Brazil. Radiat. Prot. Dosim., 121: 420-424. DOI: 10.1093/rpd/ncl075
- Salinas, I.C.P., C.C.C. Conti and R.T. Lopes, 2007. Effect of windows and doors on the gamma shielding factor for typical houses in Brazil. Health Phys., 92: 251-256. DOI: 10.1097/01.HP.0000250798.99581.00
- UNSCEAR, 2000. Sources and Effects of Ionizing Radiation. 1st Edn., United Nations Publications, New York, ISBN-10: 9211422388, pp: 654.

